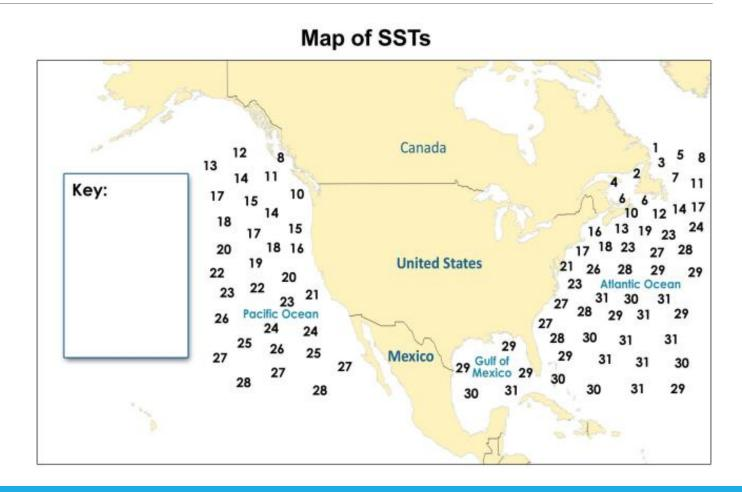
Surface Circulation Introduction

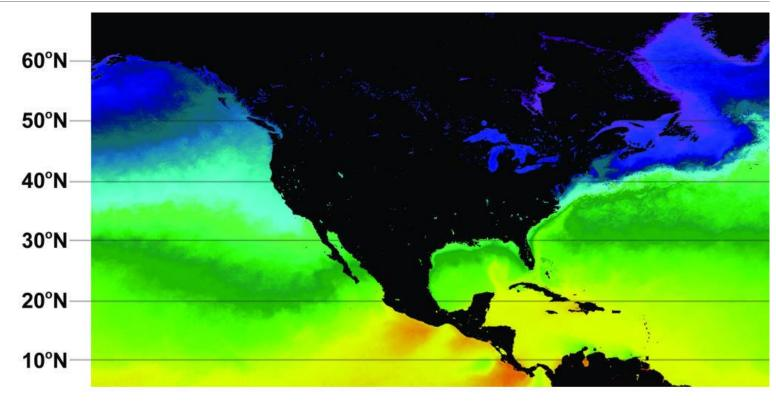
On the map of sea surface temperatures (SSTs) provided, shade all of the SSTs that are in the 30s one color. Shade the 20s another color, 10s and so on. Create a key with your colors.

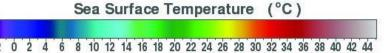
Working with your group, complete Qs 2 – 8 on pages 158 through 159 of the Marine Science: The Dynamic Ocean textbook.



Surface Circulation Guided Practice

Read pages 164 – 172 in the Marine Science: The Dynamic Ocean textbook. Complete Qs 9 – 14.





Surface Circulation Independent Practice

Read page 173 in the Marine Science: The Dynamic Ocean textbook. Complete Qs 15 – 17. Write the answers to questions on the back of the map provided.

Note: Question 16 says to "<u>DESCRIBE SPECIFICALLY</u>" and Question 17 asks for an explanation of "<u>WHY OR WHY</u> NOT?"

